



Personalise Your UPSC Prelims Preparation With Sandhan

(A Personalised Test Series Feature of All India GS Prelims Test Series)

Preparing for the UPSC Prelims exam is not just about practicing mock tests; it's about practicing them smartly.

Recognizing the diverse learning levels and specific needs of aspirants, we've developed Sandhan, a personalized test series feature within the All India GS Prelims Test Series.

KEY FEATURES OF SANDHAN



Extensive Collection: Access 15000+ high-quality questions prepared by VisionIAS and UPSC Previous Year Questions(PYQs).



Flexibility in Question Selection: Choose between VisionIAS questions or UPSC Previous Year Questions.



Performance Improvement: Receive personalised recommendations identifying focus areas for further improvement, based on performance analysis



Personalised Test Creation: Customise tests by selecting subjects and topics according to individual preferences.



Timed Assessments: Evaluate and enhance time management skills with timed tests of varying questions and lengths.



Student Dashboard: Track subject-specific performance and overall progress through an intuitive student dashboard.

KEY ADVANTAGES OF SANDHAN



Tailored Practice: Aspirants select specific subjects and topics, focusing preparation on personal strengths.



Comprehensive Coverage: Access to a wide array of questions ensures thorough syllabus preparation.



Effective Time Management: Timed assessments help develop crucial exam-time management skills.



Personalised Assessment: Choose between VisionIAS questions and UPSC Previous Year Questions to suit personal needs.



Targeted Improvement: Recommendations highlight improvement areas, aiding strategy refinement.



Enhanced Confidence: Customized sessions and feedback build readiness and confidence for the exam.

This innovative tool allows students to tailor their practice sessions to their unique requirements, enabling a more focused and effective preparation. With Sandhan, aspirants can align their study practices with their personal learning styles and objectives, ensuring a holistic and targeted approach to tackling the UPSC Prelims.



Scan QR code to register and download brochure"All India GS Prelims Test Series"



Scan QR code to learn how Sandhan Personalised
Test can be a transformative platform



























AHMEDABAD BENG

DENGALONO

HOPAL

HANDIGARH

GUWAHATI

HYDERABA

JA

JODHPL

LUCKNO

PRAYAG

PUNE

RANCH

INDEX

| 1 International Relations51.1 India and the Neighbourhood51.2 Bilateral exchanges81.3 Global summits in news181.4 Conflicts in News201.5 Global Water Bodies27 | 3 |
|--|---|
| 2. Economy. |) |
| 3.1 Environment | 5 |

| 3.4 National Water Bodies | .39 |
|-------------------------------------|------|
| 3.4.1 Lakes and other wetlands | .39 |
| 3.4.2 New Ramsar Sites in India | 40 |
| 3.4.3 Dams and other river projects | . 41 |
| 3.4.4 Rivers | .42 |
| 3.5 Disasters (Global) | 44 |
| 3.6 Disaster Affected Areas (India) | 46 |
| 4. Science and technology | 48 |
| 4.1 Science (World) | 49 |
| 4.2 Science (India) | 50 |
| 5. Culture | 53 |
| 5.1 Temple in News | .53 |
| 5.2 Key Cultural Sites | 54 |
| 5.3 Festivals in News | |
| 5.4 Tribal art and culture | 56 |
| 5.5 GI Tags | .57 |



Note to Students

Dear Students,

In our endeavour to streamline your Prelims preparation, we are pleased to announce our new initiative, "PT 365: News through maps".

What is it?

The 'PT 365: News through maps' document is a curated document designed to help students develop a visual approach for tackling map-based questions in the examination. The document gathers all major places in the news alongside their development and context. These places are presented in collective maps to aid the student in connecting the dots.

Features of the PT 365 - News through maps documents:



One theme, one map approach: News items of similar nature have been clubbed together in a single map to give the student a sense of the overall picture.



Geographical details of places: Additional geographical information like water bodies, neighbouring countries etc. has been added in international relations.

We sincerely hope that the 'PT 365: News through maps' will aid in quickly revising places in the news and creating a new approach for map-based questions. As part of the PT 365 series, we are confident that PT 365: News through maps will save students' time and enrich their preparation.

"We are what we repeatedly do. Excellence, therefore, is not an act but a habit" - Aristotle

All the Best, Current Affairs Team, Vision IAS



1. INTERNATIONAL RELATIONS

1.1 India and Neighbourhood



1. Bangladesh (Capital: Dhaka)

- ➤ Context: Fifth Annual Defence Dialogue was recently held between India and Bangladesh in Dhaka (Bangladesh).
- Land borders: India (4096 km border with Indian states of West Bengal, Assam, Meghalaya, Tripura and Mizoram), Myanmar (southeast).
- Water bodies: Bay of Bengal
- ➤ Other fact: Home to Sundarbans mangrove forest, one of the largest such forests in the world (140,000 ha)



2. Sri Lanka (Legislative capital: Sri Jayawardenepura Kotte and Executive and Judicial capital: Colombo)

- ➤ Context: India and Sri Lanka marked their 75th anniversary of diplomatic relations in 2023.
- Water Bodies: Island country lying in Indian Ocean and separated from peninsular India by Palk Strait.
- > Other Facts:
 - Ashoka sent his children Mahendra and Sangamitta to spread the teachings of Lord Buddha at the request of King Devanampiya Tissa of Sri Lanka.
 - > Two-thirds of the world's oil and half of the world's container transportation passes through the south of Sri Lanka.



3. Malaysia (Capital: Kuala Lumpur)

- Context: India and Malaysia have agreed to settle trade in Indian rupees in addition to current modes of settlement in other currencies.
- ➤ Land Borders: Thailand (north), Singapore (south), Indonesia (southwest) and Brunei.
 - Malaysia consists of two non-contiguous regions: Peninsular Malaysia (West Malaysia) located in Malay Peninsula, and East Malaysia (Malaysia Timur), which is on island of Borneo.
- Water Bodies: South China Sea(north), Strait of Malacca (west), Sulu Sea (northeast), and the Celebes sea (southeast).
- ▶ Other facts: Malaysia has allowed Visa free entry for Indians for stay up to 30 days.



4. Philippines (Capital: Manila)

Context: India and Philippines during 5th meeting of the Joint Commission on Bilateral Cooperation (JCBC) decided to expand their defence partnership.

> Water Bodies:

- Philippines is an archipelago (of over 7,000 islands) in south-eastern Asia between the South China Sea and the Pacific Ocean.
- ➤ It is divided into three island groups: Luzon (largest island of country), Visayas, and Mindanao.
- ➤ Bounded by Philippine Sea, Celebes Sea, Sulu Sea and South China Sea.



5. Lao PDR or Laos (Capital: Vientiane)

- ➤ Context: Five MoUs were signed between India & Laos for the implementation of five Quick Impact Projects (QIPs) in the fields of education, health, water facility and IT.
- ➤ Land Borders: China(north), Vietnam (northeast and east), Cambodia (south), Thailand (west), and Myanmar(northwest).



6. Vietnam (Capital: Hanoi)

- ➤ Context: Recently India and Vietnam reiterated commitment to deepen strategic partnership.
- Land Borders: China (North), Laos and Cambodia (West)
- Water Bodies: The South China Sea (East and South).



1.2 Bilateral Exchanges

Saudi Arabia (Capital: Riyadh)

➤ Context: Indian prime minister and Saudi crown prince co-chaired the first summit-level meeting of the India-Saudi Arabia Strategic Partnership Council (SPC).

> Land Borders:

- Jordan, Iraq, and Kuwait (north), Qatar, UAE, and Oman (east); Yemen (south and southwest).
- Water Bodies: Red Sea and the Gulf of Aqaba (west) and Persian Gulf (east).

Other Facts:

- The country occupies about four-fifths of the Arabian Peninsula.
- Arabian Peninsula contains the world's largest sand area, the Rub al-Khali ("Empty Quarter").
- Site of that Islam's holiest cities, Mecca and Medina.
- ➤ To the east, along the Persian Gulf, are the country's abundant oil fields.



UAE (Capital: Abu Dhabi)

- ➤ Context: India-UAE Comprehensive Economic Partnership Agreement (CEPA) completed one year. Also, Union Cabinet recently approved Bilateral Investment Treaty with UAE.
- ▶ Land Borders: Saudi Arabia (west and south) and Oman (east and northeast).
- ➤ Water Bodies: Persian Gulf (west), Strait of Hormuz and Gulf of Oman (east).

Other Facts:

- Dhabi(largest), Dubai, Sharjah, Ajman, Umm Al Quwain, Ras Al Khaimah and Fujairah.
- Some of the world's largest sand dunes are located east of 'Arādah in the oases of Līwā.
- Important oases are at Al-Ain, east of Abu Dhabi.



Armenia (Capital: Yerevan)

- ➤ Context: Union Cabinet approved the MoU with Armenia on Cooperation in the field of sharing successful Digital Solutions implemented at Population Scale for Digital Transformation.
- Land Borders: Azerbaijan, Nagorno-Karabakh Republic (a disputed territory), Turkey, Nakhchivan Autonomous Republic (an exclave of Azerbaijan), Georgia, and Iran.
- Other fact: Landlocked country of Transcaucasia (populated region to the south of the Caucasus Mountains).



The United States (Capital: Washington, D.C)

➤ Context: Indian PM visited the US on 3rd Official State Visit (the earlier two state visits happened during 1969 and 2009).

Land borders:

- > US includes 48 conterminous states and the state of Alaska, and the island state of Hawaii.
- > The conterminous states are bounded by Canada (north) and Mexico (south).

Water Bodies:

➤ Atlantic Ocean(east), Gulf of Mexico (south) and Pacific Ocean(west).

Other facts:

- The US is the **fourth largest country in the world** in area (after Russia, Canada, and China).
- Home to the Great Lakes which including Lake Superior, Lake Huron, Lake Michigan, Lake Erie, and Lake Ontario.



Duqm Port

- Context: India's National Security Advisor visited port of Duqm in Oman recently.
- Land Borders: Yemen, Saudi Arabia and UAE
- Water Bodies: Arabian Sea, Strait of Hormuz, the Gulf of Oman.
- Other Facts:
 - India in 2018 secured access Duqm for military use and logistical support.
 - Port can also provide India an easy access to Red Sea via the Gulf of Aden.



Brazil (Capital: Brasilia)

Context: 2023 year marks the 75th anniversary of diplomatic relations between Brazil and India, as well as 20th anniversary of IBSA (India-Brazil-South Africa) forum.



Panama (Capital: Panama City)

- ▶ Context: India and Panama signed MoU on Electoral Cooperation.
- Land borders: Costa Rica and Colombia
- Water bodies: Caribbean Sea (an extension of the Atlantic Ocean) to north and Pacific Ocean to south.



Suriname (Capital: Paramaribo)

Contexts:

- The Indian President was conferred with the highest civilian honour of Suriname 'Grand Order of the Chain of the Yellow Star' on the occasion of 150th anniversary of the arrival of Indians in Suriname.
 - ▶ In the year 1873, the first group of 399 Indian Indentured Labours reached Suriname, on board the ship Lalla Rookh.
- MoU signed between India and Suriname in the field of the regulation of medicines i.e for Recognition of Indian Pharmacopoeia (IP) in Suriname.
- CARIBBEAN SEA

 GUYANA

 VENEZUELA

 PARAMARIBO

 COLOMBIA

 SURINAME

 GUIANA (FRANCE)

 BRAZIL

 PERU

 BOLIVIA
- Land borders: French Guiana (east), Brazil (south), and Guyana (west).
- ➤ Water bodies: Atlantic Ocean.
- ▶ Other fact: It is one of the top producers of Bauxite in the world.

Argentina (Capital: Buenos Aires)

Contexts:

- Argentina signs letter of intent with Hindustan
 Aeronautics Limited (HAL) to buy helicopters.
- India signs Agreement for Lithium Exploration and Mining Project in Argentina.
- Land borders: Chile (south and west), Bolivia and Paraguay (north), and Brazil, Uruguay (east)
- Water bodies: Atlantic Ocean (east)



Trinidad and Tobago (Capital: Port of Spain)

- Context: India Signs MoU with Trinidad and Tobago on sharing India Stack(set of open APIs (Application Program Interface) and digital public goods).
- Land borders: island country consisting of two main islands—Trinidad and Tobago—and several smaller islands.
- Water Bodies: Caribbean Sea and separated from Venezuela by the Gulf of Paria.



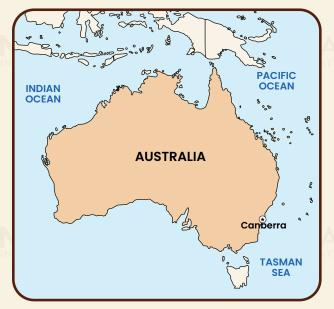
Venezuela (Capital: Caracas)

- ➤ Context: India set to resume import of oil from Venezuela after 3 years as US sanctions on Caracas ease.
- ▶ Land borders: Guyana, Brazil, and Colombia.
- Water bodies: Caribbean Sea and the Atlantic Ocean.
- Other facts: Home to Lake Maracaibo (largest lake in South America).



Australia (Capital: Canberra)

- ➤ Context: Cabinet approves Mutual Recognition Arrangement (MRA) of Authorised Economic Operators (AEO) between India and Australia.
- Water bodies: Pacific and Indian oceans
- Other fact: It is the smallest continent and one of the largest countries on Earth lying between the in the Southern Hemisphere.



South Korea (Capital: Seoul)

- Context: 2023 marks 50th anniversary of diplomatic relations between India and South Korea (Republic of Korea or RoK).
- Land borders: North Korea
- Water bodies: Sea of Japan (east), East China Sea (south), Yellow Sea(west); Korea Strait (southeast) which separates it from the Japanese island of Tsushima.



France (Capital: Paris)

- ➤ Context: Marking 25 years of their strategic relations, India and France, launched the Horizon 2047 framework.
- Land borders: Germany and Belgium (north); Spain (south), Alps, Switzerland and Italy (east).
- Water bodies: Atlantic Ocean (west); and Mediterranean Sea (south)
- Other fact: France is home to Europe's tallest peak -Monte Blonc.



UK (Capital: London)

- Context: Recently, inaugural India-UK 2+2 Foreign and Defence Dialogue was held in New Delhi to discuss and review all aspects of India-UK Comprehensive Strategic Partnership.
- Land borders: Ireland
- ▶ Water bodies: English Channel(south), North Sea (east), Irish Sea (west) and the Atlantic Ocean.
- Other facts:
 - UK includes England, Scotland, Wales, and Northern Ireland.
 - > Greenwich Meridian passes through it.



Italy (Capital: Rome)

- ▶ Context: India and Italy signed pact to deepen defence cooperation.
- Land borders: France, Switzerland, Austria, and Slovenia
- Water bodies: Mediterranean Sea, Adriatic Sea (northeast), Ionian Sea (southeast), Tyrrhenian Sea (southwest), and Ligurian Sea (northwest).



Lithuania (Capital: Vilnius)

- ➤ Context: India and Lithuania held a meeting to strengthen maritime bilateral relations.
- ➤ Land borders: Latvia(north), Belarus(east and south), Poland and the detached Russian oblast of Kaliningrad (southwest).
- Water bodies: Baltic Sea(west).
- Other facts:
 - It is the largest of the three Baltic states (other two Estonia, and Latvia).
 - Lithuanian is considered the oldest surviving Indo-European language in the world.



Egypt (Capital: Cairo)

- Context: 2023 witnessed Indian PM's first State visit to Egypt.
- ▶ Land borders: Libya, Gaza Strip, Sudan, and the Asian Sinai Peninsula.
- ▶ Water bodies: Red Sea and Mediterranean Sea



Tanzania (Capital: Dodoma)

- Context: IIT Madras establishes first international campus in Tanzania's Zanzibar.
- Land borders: Uganda, and Kenya (north), Mozambique and Zambia (south and southwest), and Burundi, and Rwanda (west).
- Water Bodies: Indian Ocean, Lake Tanganyika (west), Lake Victoria (north), and Lake Malawi (aka Lake Nyasa) and River Congo.



Guinea-Bissau (Capital: Bissau)

- Context: Guinea-Bissau exports almost the entire cashew crop (around 98 percent) to India for processing.
- > Land borders:
 - > Senegal (north), Guinea (east and south).
 - ▶ It includes Bijagós (Bissagos) archipelago and other islands that lie off the coast.
- Water Bodies: Atlantic Ocean



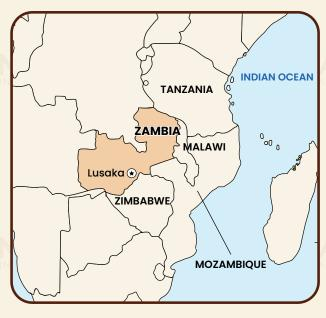
Malawi (Capital: Lilongwe)

- Context: Parliamentary delegation from Malawi is visited India.
- Land borders: Tanzania (north), Lake Malawi (east), Mozambique (east and south), and Zambia (west).
- Water Bodies: Lake Malawi (aka Lake Nyasa in Tanzania) (largest), Lake Chilwa.



Zambia (Capital: Lusaka)

- ▶ Context: Indian Defence Secretary held a meeting with Permanent Secretary, Ministry of Defence, Zambia.
- Land borders: Angola, Namibia, Botswana, Zimbabwe, Mozambique, Malawi, Tanzania and DRC.



Benin (Capital: Porto-Novo)

- ➤ Context: MEA said India is Benin's largest trade partner and significant investor.
- ▶ Land border: Burkina Faso (northwest), Nigeria (east), Togo (west), Niger (North).
- ▶ Water Bodies: Niger River, Atlantic Ocean



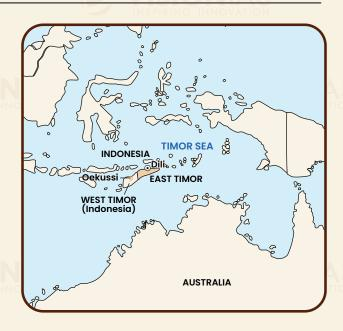
Uganda (Capital: Kampala)

- ▶ Context: Minister of External Affairs visited Uganda.
- Land borders: South Sudan (north), Kenya (east), Tanzania and Rwanda (south), and the Democratic Republic of the Congo (west).
- **▶ Water bodies:** Lake Victoria



Timor-Leste (Capital: Dili)

- Context: India has announced the opening of an embassy in Dili.
- ▶ Land borders: Western Timor (part of the Indonesian province, in southwest).
- ➤ Water Bodies: Timor Sea (southeast), the Wetar Strait (north), the Ombai Strait (northwest).





wwww.visionias.in

8468022022, 9019066066

Master

UPSC PRELIMS CHALLENGES UN CURRENT AFFAIRS With

VISIONIAS PT365





Current affairs forms the cornerstone of civil services exam preparation, permeating all its phases - **Prelims, Mains, and the Interview.** Staying updated with current affairs equips aspirants to navigate the evolving landscape of the civil services exam. With the right resources and approach, candidates can transform this vast section into a strong advantage.

What is PT 365?

PT 365 document comprehensively covers the important and relevant current affairs of the last 1 year in a consolidated manner to aid Prelims preparation. It is devised as a revision document of the current affairs.



Comprehensive Coverage

- o Entire year's current affairs coverage.
- O UPSC relevant subjects like Polity, Economy, S&T, Environment, IR, etc.
- Emphasis on topics likely to appear in upcoming prelims exam.



Clear and Concise Information

- OClear, concise presentation focusing on key issues.
- o Information from credible sources.
- Appendices for rapid revision.



QR based Smart quiz

 Interactive feature to assess aspirant's learning and comprehension.



Infographics

- Aids in understanding and retention.
- o Techniques, methods, and processes displayed.
- Strategic use of maps to enhance learning.



Government Schemes and Policies

o In-depth coverage of key government schemes, policies, and initiatives.



New Elements

 Tailored to reflect the pattern of previous year's questions.



Significance of PT 365



Ease of Revision: Content categorisation is based on subjects or topics to make it easier for aspirants to locate and revise specific areas



Value Addition: Includes infographics, related developments, or news, ensuring comprehensive coverage of important information.



Crisp Material: Crisp points have been used in the articles. It allows aspirants to easily do multiple revisions in limited span of time.



Integrated Approach: Covers basic concepts and information of all current affairs in a lucid manner, in line with previous trends of UPSC questions. Also helps in integrating key current affairs with static knowledge.



PT 365 is a time and tested document. In the previous years, it has helped lakhs of candidates to cover current affairs in a holistic way. It's impactful features make it easier for aspirants to understand current affairs and excel in the UPSC Civil Services examination.

1.3 Global summits in news



New Delhi, India

18th G20 summit Major Outcomes:

- Launch of the Global Biofuel Alliance (GBA)
- o MoU to establish India Middle East Europe Economic Corridor (IMEC).
- o Inclusion of the African Union as a permanent member of the G20.



Ostend, Belgium

2nd North Sea summit

Major Outcome:

Aim to make North Sea the largest powerhouse of Europe by 2050 by taking its offshore wind capacity to 120 GW by 2030 and 300 GW by 2050.



San Francisco, USA

3rd Indo-Pacific Economic Framework for Prosperity (IPEF) Ministerial Meeting



Havana, Cuba

G77+China Summit

Major Outcome: India reiterated its commitment towards Global South.



Johannesburg, South Africa

15th BRICS summit

Major Outcome: Expansion of BRICS with five new members- Egypt, Ethiopia, Iran, Saudi Arabia and the UAE.



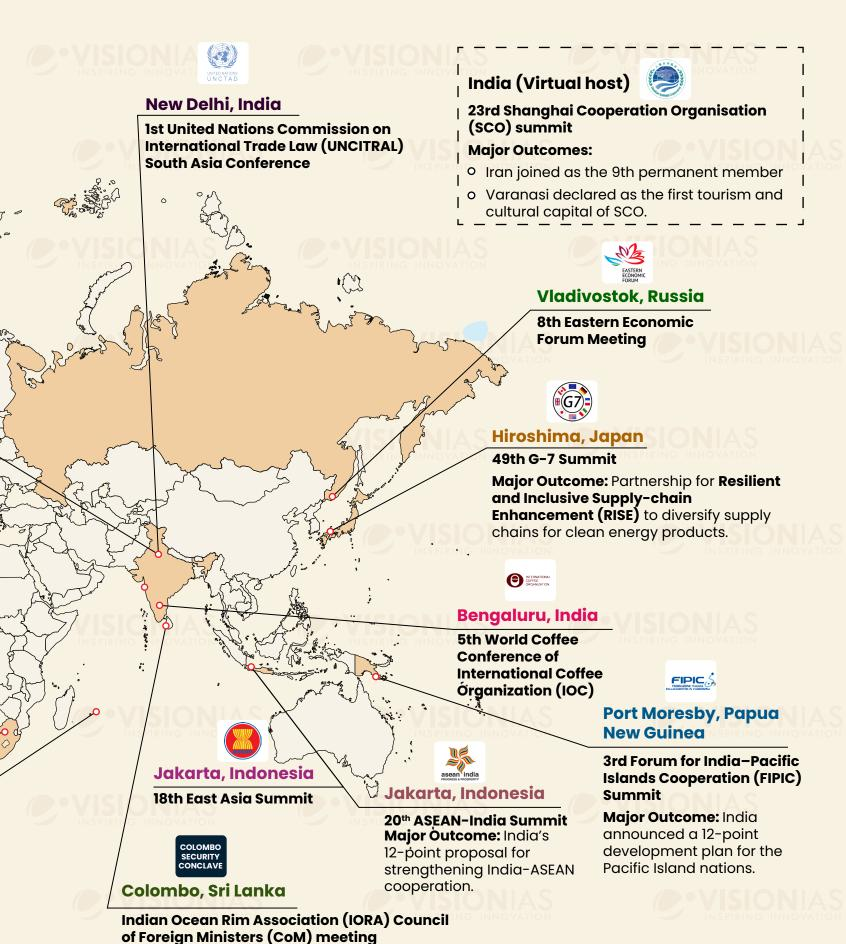
Mauritius, Africa

Vienna, Austria

91st General Assembly

meeting of the INTERPOL

6th National Security Adviser level meeting of Colombo Security Conclave.



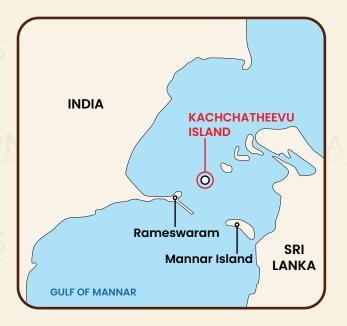
1.4 Conflicts in News

Katchatheevu Island

➤ Context: Tamil Nadu Chief Minister revived the debate over Katchatheevu, by reiterating the demand for retrieval from Sri Lanka.

About Katchatheevu

- Katchatheevu is an uninhabited speck, between India and Sri Lanka in the Palk Strait.
- > It lies northeast of Rameswaram (India) and southwest of Jaffna (Sri Lanka).
- > It is important to the fisherfolks of the two countries who have been traditionally using the islet for fishing.
- In 1974, as part of 'Indo-Sri Lankan Maritime agreement', India ceded Katchatheevu to Sri Lanka.

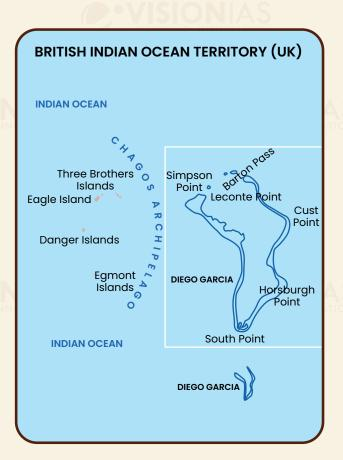


British Indian Ocean Territory (BIOT)

Context: 32 Indian fishermen have been detained by the British Navy for trespassing into the British Indian Ocean Territory (BIOT) while fishing in the high seas.

About BIOT

- BIOT is the overseas territory of the United Kingdom in the central Indian Ocean, established in 1965.
- Since 1976 it has been coterminous with the Chagos Archipelago.
- It constitutes a semicircular group:
 - comprising the Salomon Islands, Peros Banhos atoll, Nelsons Island, the Three Brothers Islands, the Eagle Islands, Danger Island, the Egmont Islands, and Diego Garcia atoll.
 - Diego Garcia Atoll, is the largest and southernmost landmass in the group and the location of a significant U.S. military base.



Israel (Capital: Jerusalem)

- Context: Israel declared war on Palestine militant group Hamas under Operation Iron Swords, following their unprecedented attack under Operation Toofan Al-Aqsa (Al-Aqsa Flood).
- **▶** Land Borders:
 - > Jordan, Syria, Lebanon, and Egypt.
- Water Bodies: Mediterranean Sea, Dead Sea, Jordan River, Sea of Galilee



VISIONIAS INSPIRING INNOVATION

Syria (Capital: Damascus)

- ➤ Context: Turkiye steps up strikes on militants as conflict escalates in Syria.
- > Land Borders:
 - > Turkey (north), Iraq (southeast), Jordan (south), Lebanon and Israel (southwest).
 - ➤ Its area includes territory in the Golan Heights that has been occupied by Israel since 1967.
- Water Bodies: Mediterranean Sea



Nagorno-Karabakh Region

- Context: India supports OSCE Minsk Group for a peaceful resolution of the conflict between Armenia and Azerbaijan over Nagorno-Karabakh region.
 - OSCE is the world's largest regional security organization with 57 participating states.
 - ➤ The Minsk Group was created in 1994 to address the dispute and is co-chaired by the United States, France, and Russia.
- Land Borders: It is a landlocked mountainous area in South Caucasus.
- Other Facts:
 - The region is referred to as **Artsakh** by Armenians and was claimed by both Azerbaijan and Armenia after the fall of the Russian Empire in 1917.
 - The territory is recognised as part of Azerbaijan, but its inhabitants are predominantly ethnic Armenians.



Senegal (Capital: Dakar)

- ➤ Context: Recently witnessed clashes.
- Land borders: Mali (east); Guinea and Guinea-Bissau (south) Gambia (west)
- Water bodies: Sénégal River (north and northeast), Atlantic Ocean (west).
- ▶ Other fact: It lies in depression known as Senegal-Mauritanian Basin.



Ethiopia (Capital: Addis Ababa)

Context:

- Ethiopia's government has declared a state of emergency in its second-largest region, Amhara.
- ▶ Land borders: Eritrea (north), Djibouti (northeast), Somalia (east), Kenya (south), South Sudan and Sudan (west).
- > Other facts:
 - > Landlocked country on Horn of Africa.
 - Largest and most populated country in Horn of Africa.



Nigeria (Capital: Abuja)

> Context:

- ➤ Indian Defence Minister attended the swearing in ceremony of Nigerian President.
- Nigeria has declared a State of Emergency over Food Security.
- Land borders: Niger (north), Chad and Cameroon (east), Benin (west).
- Water bodies: Gulf of Guinea
- > Other fact: Often called as Giant of Africa.



Sudan (Capital: Khartoum)

- ➤ Context: Heavy fighting raged across Khartoum.
- ▶ Land borders: Egypt, Libya, Chad, Central African Republic, South Sudan, Ethiopia and Eritrea.
- Water bodies: Red Sea.



Niger (Capital: Niamey)

- ➤ Context: Military seized power in Niger.
- ▶ Land borders: Algeria (northwest), Libya (northeast), Chad (east), Nigeria and Benin (south), Burkina faso and Mali (west).
- ➤ Water Bodies: Niger River (3rd-longest river in Africa after the Nile and Congo rivers).



Libya (Capital: Tripoli)

- ➤ Context: Clashes between two leading armed groups in Tripoli, only civilian airport, have led to its closure.
- Land borders: Egypt (east), Sudan (southeast), Niger and Chad (south), and Tunisia and Algeria (west).
- Water Bodies: Mediterranean Sea
- Other Facts: Ghibli a hot arid wind blows from south over entire country.



Gabon (Capital-Libreville)

- Context: Gabon military officers declare coup after president wins disputed election.
- ▶ Land borders: Equatorial Guinea, Cameroon, and the Republic of the Congo.
- Water Bodies: Atlantic Ocean (west)
- Other Facts: It is a country at the Equator.



Sahel Region

- Context: Three Sahel nations-Mali, Burkina Faso and Niger- have signed a defence pact to cooperate against threats of armed rebellion or external aggression.
- About Sahel Region
 - It is a semi-arid region of western and north-central Africa that stretches from Atlantic Ocean to the Red Sea along Sahara desert's southern rim.
 - ➤ Countries: Burkina Faso, Cameroon, Chad, Gambia, Guinea Mauritania, Mali, Niger, Nigeria and Senegal.
 - > It forms a transitional zone between Sahara desert to the north and savannas to the south.



Burkina Faso (Capital: Ouagadougou)

- ➤ Context: Burkina Faso orders the French embassy's defense attache to leave.
- Land borders: Mali(north and west), Niger(northeast), Benin(southeast), and Côte d'Ivoire, Ghana, and Togo(south).



Canada (Capital: Ottawa)

- ➤ Context: Diplomatic tensions flared between Canada and India following the Canadian PM's accusation that Indian agents were involved in the murder of Sikh separatist leader in Canada.
- ▶ Land borders: United States (south), Greenland (northeast) and the U.S. state of Alaska (west).
- Water bodies: Pacific Ocean(west), Arctic Ocean (north) Atlantic Ocean (east).
- Other facts:
 - ➤ Canada is the **second largest country in the world in area** (after Russia).
 - Largest of Canada's physiographic regions is the Canadian Shield.



Ecuador (Capital: Quito)

- ➤ Context: Emergency has been imposed due to the assassination of a political leader.
- Political Boundaries: Colombia (north), Peru (east and south)
- Water bodies: Pacific Ocean (west).
 Other facts:
 - > Galapagos Islands come under its jurisdiction.
 - ➤ Occupies part of the Amazon basin and is situated on the Equator.



Guyana (Capital: Georgetown)

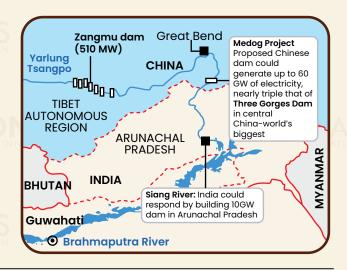
- Context: Venezuela and Guyana saw tensions over a border dispute around the Esequibo river, and an offshore area.
- ▶ Land borders: Suriname (east), Brazil (south), and Venezuela (west).
- Water bodies: Atlantic Ocean (north)



1.5 Global Water Bodies in News

Siang River

- ▶ Context: India to Counter China's dam with Barrage in Siang River.
- Known as Yarlung Tsangpo in China.
- > Principal constituent river of Brahmaputra.
- ▶ Enters Arunachal Pradesh after the Great Bend and joins Lohit and Dibang.



South China Sea

- ▶ Context: Philippines removed China's floating barrier in the Scarborough Shoal which blocked Philippines fishing boats.
- ▶ Littoral states are Brunei, Indonesia, Malaysia, Philippines, Taiwan and Vietnam.
- China claims around 90% of the region as its EEZ based on the Nine-dash lines.
- Nine-dash lines was introduced in 1947 through China's historical claims over the Paracel and Spratly Islands.
- Till 1952, it was Eleven dash lines and the Communist China gave up its claim on Gulf of Tonkin.



Red Sea

> Contexts:

- ▶ US have deployed new forces and warships to Red Sea.
- ➤ India-bound cargo ship hijacked by Houthi rebels in Red Sea.
- An inlet of Indian Ocean between Africa and Asia.
- ▶ Boundary countries are Egypt, Saudi Arabia, Yemen, Sudan, Eritrea and Djibouti.
- Occupies a part of Great Rift Valley (Afro-Arabian Rift Valley).
- ➤ One of the saltiest bodies of water in world.










East Sea (Sea of Japan)

- Contexts: China and Russia will start joint air and sea drill (Northern/Interaction-2023).
- ➤ Marginal sea of western Pacific Ocean.
- ▶ Bounded by Japan and Sakhalin Island and Russia and Korea.









2. ECONOMY

2.1 Ports

Kandla Port (Deendayal Port)

- Kandla port is the only major port in India which is privately owned.
- » It is the largest port in the country in cargo handling.
- Port is surplus in renewable energy generation.

Kolkata Port

- The Oldest major port of India, now called the Shyama Prasad Mookherjee Port (Only major Riverine port).
- One of the main ports currently handling the transhipment cargo.

Paradip Port

Paradip Port is the largest cargo-handling port on the east coast and ranked first in 2022 in terms of productivity.

Mumbai Port

- »Mumbai port is India's largest Natural port and
- currently handling the transhipment cargo.

harbour. »One of the main ports

JNPT

- It is the largest container port in India.
- »One of the main ports currently handling the transhipment cargo.

Mormugao Port

>Workers affiliated with various unions staged a protest outside the Mormugao Port Authority (MPA), expressing frustration over the prolonged delay in settling the wage negotiation.

New Mangalore Port

Port is surplus in renewable energy generation.

Visakhapatnam Port

- The Port is the 3rd largest Port in the country by capacity and 4th largest by traffic.
- »Port is surplus in renewable energy generation.

Ennore (Kamarajar Port)

- > The Ennore Port in Tamil Nadu is the only corporatized port registered as a company.
- »One of the main ports currently handling the transhipment cargo.

Chennai Port

Chennai Port organized the India-Russia workshop on Operationalization of the Eastern Maritime Corridor.

V. O. Chidambaranar Port Trust

- » Port is surplus in renewable energy generation.
- » One of the main ports currently handling the transhipment cargo.

Vizhinjam Port, Kerala

>Union Minister of Fisheries launched a project for Artificial Reefs under Pradhan Mantri Matasya Sampada Yojana (PMMSY).

Cochin Port

One of the main ports currently handling the transhipment cargo.

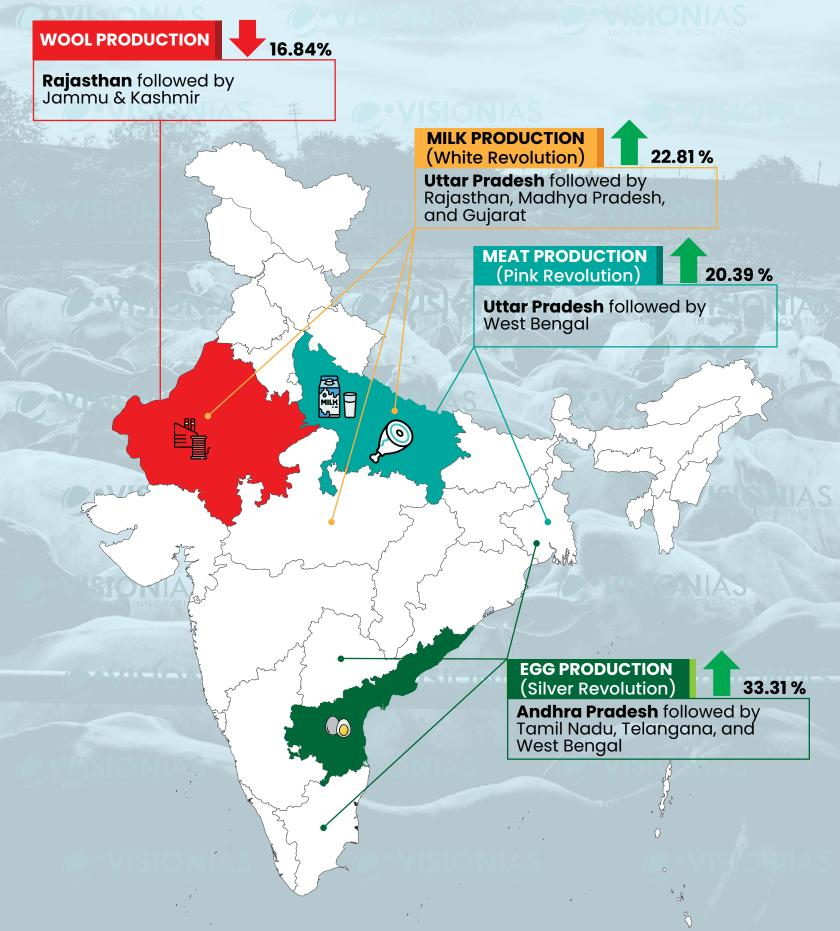


Major Ports



Ports

2.2 Livestock Sector







Mastering CSAT: A Strategic Roadmap for

UPSC Prelims Examination

The UPSC Prelims is the initial, highly competitive stage of the Civil Services Examination, consisting of two objective-type papers: General Studies and the Civil Services Aptitude Test (CSAT). These papers assess a candidate's knowledge, understanding, and aptitude.

With the CSAT's growing complexity, achieving the 33% qualifying score is challenging. Aspirants must navigate time management, adapting to changing difficulty levels, maintaining balance with General Studies, and finding quality practice materials. This underscores the importance of a well-planned strategy.

Strategic Framework for CSAT Preparation ***





Initial Self-Assessment: Begin with a self-evaluation using the previous year's CSAT papers to identify strengths and areas for improvement.



Study Plan: Develop a structured study plan, focusing on high yielding areas and selecting reliable study sources.



Regular Practice and Post-Test Analysis: Solving and analyzing previous year papers and mock tests to familiarize with the exam format and question types, ensuring a strategic approach to covering the comprehensive syllabus effectively.



Seeking Personalized Mentorship: Engage with mentors to receive customized strategies for improvement. Alongside essential stress management guidance, ensuring a focused and balanced preparation journey.



Reasoning: Sharpen your logical and analytical reasoning by practicing diverse question types from Clocks, Calendars, Series & Progression, Direction, Blood Relation, Coding-Decoding, Syllogism, and so on.

Focus on understanding patterns and building a step-by-step approach to solving problems.



Maths and Basic Numeracy: Strengthen foundational mathematics by revisiting basic concepts and practicing regularly.

Utilize shortcuts and mental math techniques for quicker calculations.



Comprehension: Improve your reading speed and comprehension by regularly reading newspapers.

Practice summarizing paragraphs and infer the main ideas to enhance understanding.



Elevate CSAT preparation with VisionIAS's CSAT Classroom Program. This comprehensive course is designed to build fundamental concepts, enhance problem-solving abilities, and foster critical thinking. Featuring offline/online and recorded classes, personalized mentoring, and regular practice through tutorials, it sets you on the path to mastering the CSAT.



Scan OR Code for



Further refine your preparation with our All India CSAT Test Series & Mentoring Program, comprising:

O Detailed explanations for every test paper.

- Comprehensive UPSC CSAT syllabus coverage.
- Personalized one-to-one mentoring.
- Flexible schedule and Innovative Assessment System.
- O Live online/offline test discussion and post-test analysis.

Scan QR code to register and download the brochure

Embark on your journey to civil services with VisionIAS, where your ambition is met with our expertise and support.

ENVIRONMENT

3.1 Environmental Summits

Bonn, Germany

- 5th International Conference on Chemicals Management (ICCM) (2023)
- Major Outcome: Agreement on a new UN framework to protect environment from harmful chemicals

Paris, France

Summit for a **New Global Financing Pact** (2023)

Geneva, Switzerland

- o COP-5 of the **Minamata Convention** (2023)
- o **Major Outcome:** Agreement on a threshold for mercury waste

Vancouver, Canada

- o 7th Assembly of the **Global Environment Facility** (2023)
- o **Major Outcome:** Launch of the Global Biodiversity Framework Fund

Washington DC, USA

1st Global Environment Facility (GEF) Council meeting of Global Biodiversity Framework Fund (GBFF) (2024)

Bogota, Colombia

- Meeting of 11 Asian and South American River dolphin range countries (2023)
- o **Major Outcome:** 1st of a kind Global declaration of River Dolphins by 2030

Belem, Brazil

- o Amazon Summit (2023)
- Major Outcome:Belem Declaration

Nairobi, Kenya

- o 1st Africa Climate Summit (2023)
- Major Outcome: Adopted 'Nairobi Declaration'

Brazzaville, Congo

- o Three Basins Summit (2023)
- o Founding Summit of the Amazon Congo Borneo Mekong – Southeast Asia, Summit of the Three Basins, Biodiversity Ecosystems, and Tropical Forests (S3B EBFT)

Davos, Switzerland First Movers Coalition (FMC) Leadership Meeting of the World Economic Forum (2023) Samarkand, Uzbekistan Portorož, Slovenia o COP14 to Convention on the **Conservation of Migratory** COP 23 of Barcelona **Species of Wild Animals** Convention (2023) (CMS) (2024) o Major Outcome: Initiative for Central Asian Flyway New Delhi, India 33rd Conference on World Animal Health (2023) Mumbai, India G20 4th Environment and **Climate Sustainability** Working Group (ECSWG) meeting (2023) o 59th Council session of International Tropical **Timber Organisation (ITTO) (2023)** o **Major Outcome:** Timeline for decision on extension of the International Tropical Timber Agreement Goa, India o 4th Clean Energy Ministerial (CEM14) and 8th Mission Innovation (MI-8) meeting (2023) Addis Ababa, Ethiopia o 19th African Ministerial Conference **Dubai, UAE** on the Environment (AMCEN) (2023) O COP28 of United Nations Framework Convention O Major Outcome: Addis Ababa on Climate Change (UNFCCC) (2023) Declaration o Major Outcome: Loss and Damage fund operationalized Kampala, Uganda O High-Level Inter-Ministerial Conference on Migration, Environment, and Climate **Change** (MECC) (2022)

O Major Outcome: Adopted 1st Regional Kampala Ministerial Declaration on MECC



News Today is **Daily Current Affairs bulletin** that simplifies newspaper reading and keeps you updated with daily events. It helps aspirants in:



Understanding the development in any news.



Developing an eye for identifying the kind of news that should be read in the newspapers.



Understanding the different technical terms, complex phenomenon appearing in news.



Key Features of ______ News Today Document

- Sources: It covers multiple sources like the Hindu, Indian Express, PIB, News on Air, Economic Times, Hindustan Times, the Mint etc.
- Segments: It covers primary News of the day, Also in News and special focus on Personalities and Places in News in 4 pages.
- Primary News of the Day: It covers main news of the day in less than 180 words. The main focus of this news is to cover the recent development in detail.
- Also in News and Places in News/Personality in News: It covers in 80 words sections like important terms appearing in the news, Protected areas & Species in News etc.



Key Features of ______ News Today Video

- Key Headlines: We encapsulate the six most important news stories of the day, ensuring you get a quick overview of the key events without overwhelming details.
- Places in News/Personality in News: Every day, we delve deeper by highlighting a significant place or a notable personality in the news.
- Quick Updates: In this section, we cover trending topics quickly, keeping you in loop with what's happening around the world.
- Test Your Learning: At the end of each News Today Video Bulletin, we test your understanding with an MCQ section. This interactive feature makes learning not just informative but also fun, ensuring that you retain the knowledge effectively.
- Resources: You'll find links in the description to the "News Today" PDF document, which complements your video experience, and an MCQ quiz with questions and answers to solidify your learning.



Watch News Today Video Bulletin every day at 9 PM



Scan the QR code to download the News Today document



Scan the QR code for News Today Quiz

3.2 PROTECTED AREAS IN INDIA 3.2.1 TIGER RESERVES



Ranthambore Tiger Reserve, Rajasthan

Context: NTCA approved shifting of 3 tigers

- Located at junction of Aravali and Vindhya hill ranges.
- Comprises of Ranthambore N.P., Sawai Mansingh and Keladevi W.S.

Dudhwa Tiger Reserve, Uttar Pradesh



Context: Female Tiger found in its buffer zone.

- > Located along India-Nepal border
- > CA|TS recognized
- » Important Bird Area

Kamlang Tiger Reserve, Arunachal Pradesh



Context: Conducted a butterfly walk and nature trail event.

- > Important Bird Area
- > Lies between Namdapha N.P. and Lang River

Kaziranga National Park and Tiger Reserve, Assam



Context: 30 years of Project Elephant commemorated here.

- > UNESCO World Heritage Site.
- Lies between Brahmaputra and Karbi Anglong hills

Dampa Tiger Reserve, Mizoram



Context: A new species of toad Bufoides bhupathyi was found

- Known for high density of Clouded Leopard Population
- ➤ Important Bird Area

Similipal Tiger Reserve, Odisha



Context: Melanistic tigers have been recorded only here

- Part of UNESCO's Man and Biosphere Program
- Important Bird Area

Palamau Tiger Reserve, Jharkhand



Context: Four soft-release centres for Cheetals are under construction.

- > Part of Betla N.P. and Palamau W.S.
- Important Bird Area

Satkosia Tiger Reserve, Odisha



Context: Tigers from Kanha and Bandhavgarh Tiger Reserves (Madhya Pradesh) relocated here.

- > River: Mahanadi
- ➤ Part of Mahanadi Elephant Reserve

Veerangana Durgavati Tiger Reserve, Madhya Pradesh

Context: NTCA accords **approval** to the Tiger reserve.

- > Singorgarh Fort located here
- > To be 7th TR in Madhya Pradesh

Anamalai Tiger Reserve, Tamil Nadu

Context: Forest Department took up mass removal of invasive species in Ulandy range in its core area

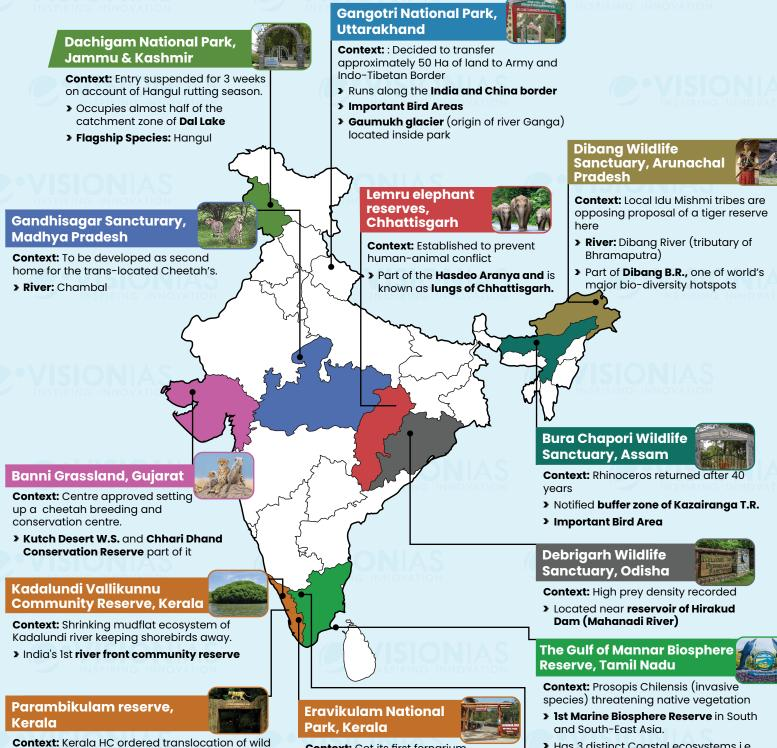
- Carved out of Tamil Nadu portion of Anamalais (Western Ghats).
- Home for 6 indigenous communities-Malai Malasars, Kadar, Malasar, Muduvan, Pulayar, Eravallar.
- CA|TS recognized

Kalakad TR or Kalakad Mundanthurai TR, Tamil Nadu

Context: Plea in Madras high court to restrict entry of outsiders inside KMTR

- Forms part of the interstate (Kerala and TN) Agasthyamalai Biosphere Reserve.
- Established primarily for conservation of Lion Tailed Macaque
- Important Bird Areas

3.2.2 OTHER PROTECTED AREAS





- > Lies between Anamalai and Nelliampathy hills
- > Houses one of world's largest and oldest teak tree-Kannimara



Context: Got its first fernarium.

- > Anamudi peak (South India's highest peak) situated on its south
- > Houses special Neelakurinji flowers (blooms once every 12 years)





> Has 3 distinct Coastal ecosystems i.e. coral reef, seagrass bed and mangroves

Mukurthi National Park, **Tamil Nadu**



Context: Police increased vigil to curb poaching.

- > Shares borders with Mudumalai N.P. and Silent Valley N.P.
- > Important Bird Area

3.3 Water Bodies (Global)

Bering Sea

- Context: Decline in Sea ice
 - > Marginal sea in North Pacific Ocean
 - > Separates Asia and North America.
 - Boundary between USA and Russia passes through it.
 - > Has about 16 submarine canyons



Kawah Ijen Crater lake, Indonesia

- ➤ Context: Optical images taken (Copernicus Sentinel-2 mission)
 - ➤ A volcanic crater lake (Turquoise coloured)
 - Part of larger Ijen volcano complex
 - > World's Largest acidic lake.



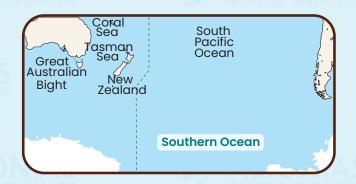
Lake Victoria

- Context: Extreme Climatic events to intensify
 - > Largest lake in Africa
 - > World's 2nd largest fresh water lake
 - Shoreline sha red by Kenya, Uganda and Tanzania.



Southern Ocean

- ➤ Context: Commercial interests in the region are thwarting protection around Antarctica.
 - ➤ Only ocean that **touches three other ocean** (Pacific, Atlantic and Indian Oceans)
 - Dominated by Antarctic Circumpolar Current (ACC): Longest, strongest, deepest-reaching current on earth.



Lake Titicaca

- Context: Shrinking due to climate change
 - > World's Highest navigable water body
 - Located in Andes Mountain Ranges
 - > Designated Ramsar Site



Panama Canal, Panama

- > Context: Hit by a severe drought
 - > Connects the **Atlantic and Pacific** ocean
 - > Divides North and South America



Lake Retba, Senegal

- Context: On verge of disappearance
 - > Also known as Lac Rose or Pink Lake
 - > Pink in colour due to algae Dunaliella salina.
 - > Devoid of life, except few algae and bacteria



Mekong River

- Context: A dam project on the river threatens World Heritage Site status of a downstream town in Laos
 - > World's 12th longest river
 - > Longest river in S.E Asia.
 - Flows through China, Myanmar, Thailand, Lao
 PDR, Cambodia and Vietnam



3.4 NATIONAL WATER BODIES

3.4.1 Lakes and other wetlands



3.4.2 New Ramsar sites in India

Tamil Nadu



Aghanashini Estuary

- Formed at the confluence of Aghanashini River with Arabian sea.
- Traditional fish farming in the estuarine rice fields (locally known as Gazni rice fields).

Magadi Kere Conservation Reserve

- Human-made wetland constructed to store rainwater for irrigation purposes.
- One of the largest wintering grounds for the Bar-headed goose in Southern India.

Ankasamudra Bird Conservation Reserve

- Human made Village Irrigation Tank built centuries back.
- Home to Painted Stork and Black-headed Ibis.

Karaivetti Bird sanctuary




Important Bird Area

Longwood Shola Reserve Forest



Important Bird Area

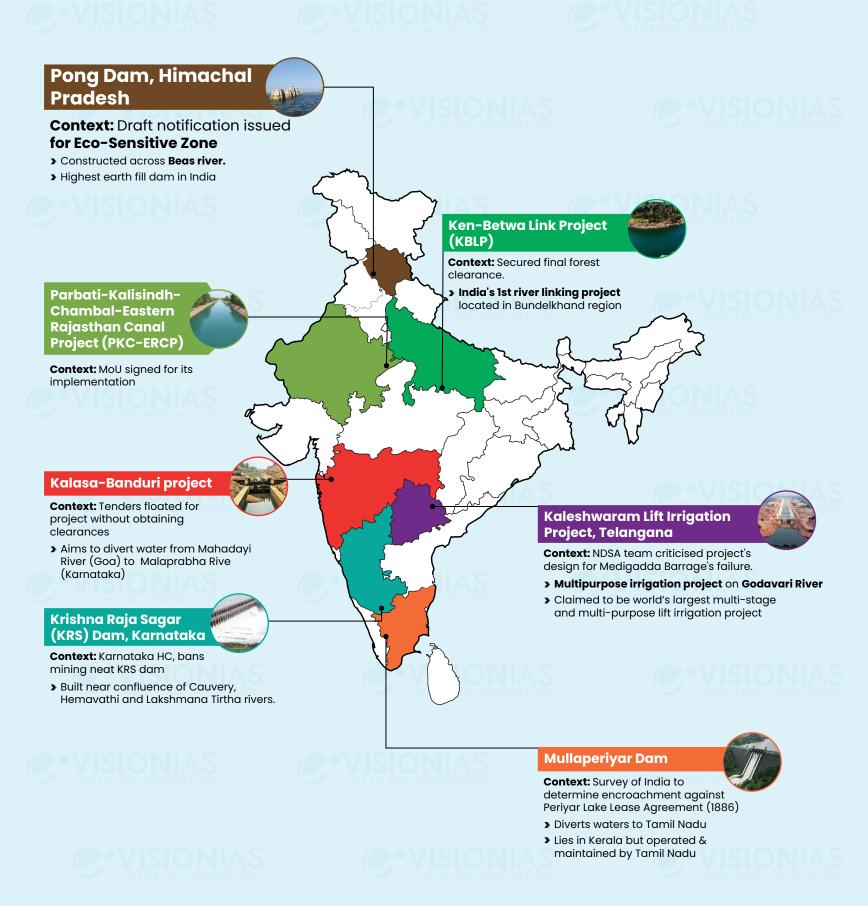
OPTIONAL SUBJECT CLASSES



- » Anthropology » Geography
- » Philosophy » Sociology
- » Public Administration
- Political Science and International Relations

Starts: 2 JULY, 5 PM

3.4.3 Dams and other river projects



3.4.4 Rivers





Current affairs form the cornerstone of civil services exam preparation, permeating all its phases - Prelims, Mains, and the Interview. Exam questions are increasingly drawn from dynamic sources, intertwining directly with current occurrences or bridging static content with present events. In this context, staying updated with current affairs equips aspirants to navigate the evolving landscape of the civil services exam. Candidates can transform this vast section into a strong

A Dual-Layered Strategy for Current Affairs

advantage with the right resources and a strategic approach.





Strengthening Your Foundation





Devote an hour daily to reading newspapers for a comprehensive understanding of global and national events.



News Today: Context Simplified

Complement daily newspaper reading with News Today, offering a concise overview of current affairs in 180 or 80 words. This resource aids aspirants in identifying crucial news, understanding technical terms, and grasping phenomena.



Monthly Current Affairs Magazine: In-Depth analysis

Dive into the Monthly Current Affairs Magazine for comprehensive coverage and detailed analysis of events. This facilitates understanding the context, significance, and implications of various events across diverse areas.



Mastering the Preparation & Revision



Weekly Focus: Strengthening Foundations
Refer to Weekly Focus to solidify your
understanding of a topic, covering static and
dynamic components along with various
aspects and dimensions of a major issue.



Highlights & Summary Documents of Economic Survey and Budget

Gain key insights from summary documents of the Economic Survey and Union Budget, distilling complex information into a compact format for easy comprehension.



PT 365 & Mains 365: Enhancing performance in the examination

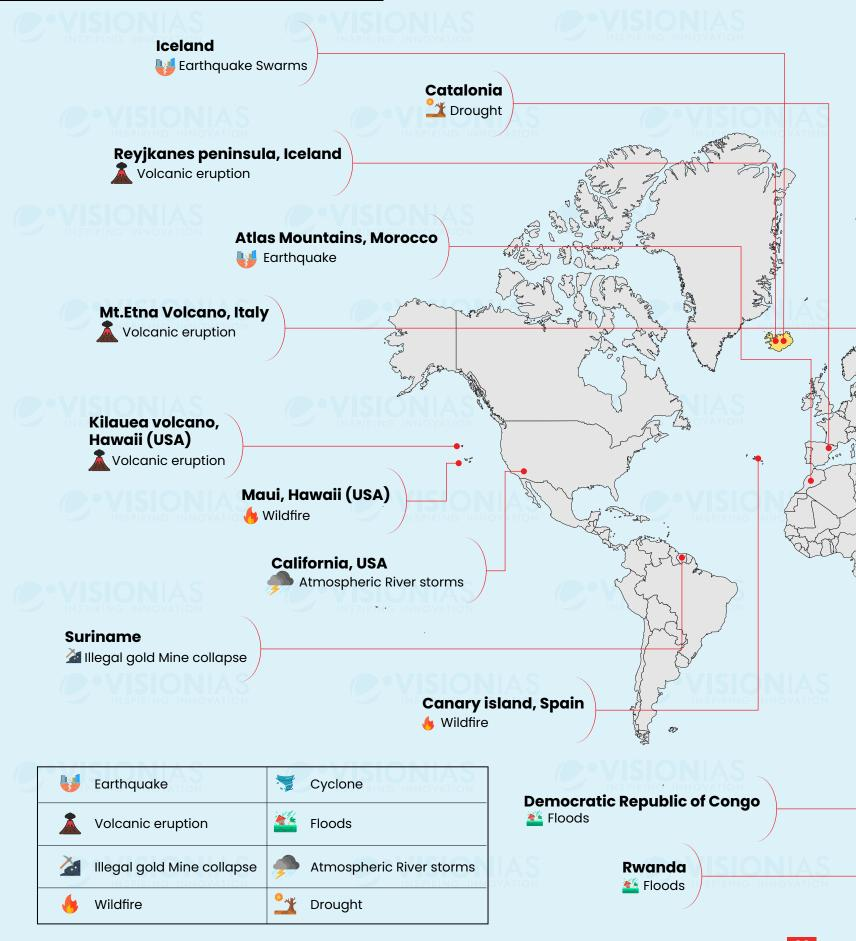
Utilize PT 365 and Mains 365 for continuous current affairs coverage throughout the year, aiding in revision for both Prelims and Mains examinations.

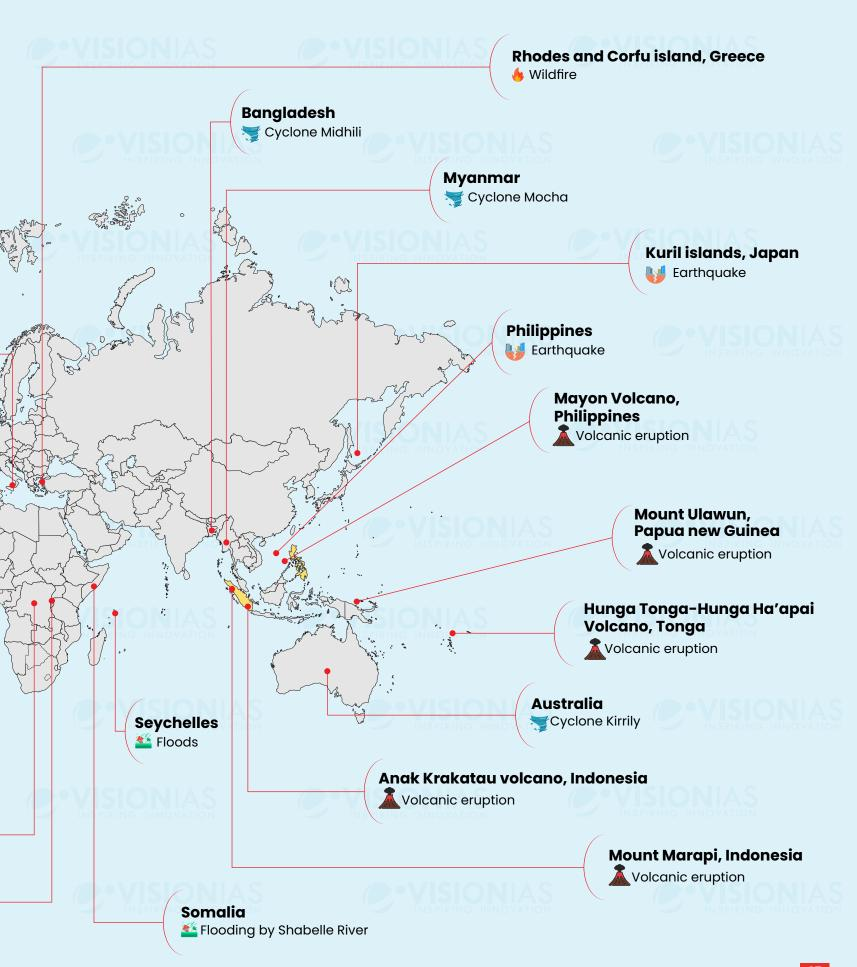


The Quarterly Revision Document of Vision IAS is useful resource for students who have missed reading monthly updates for 2-3 months. It supports on going learning by providing a summary of key developments.

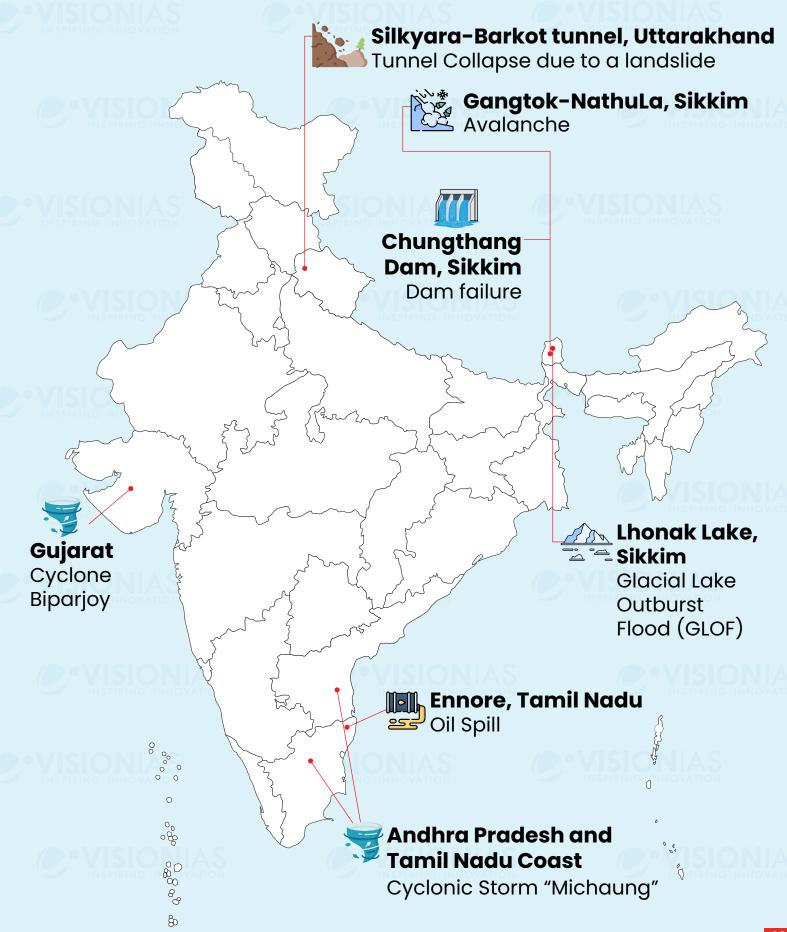
"Remember, Current Affairs is not just about memorisation but understanding the broader implications and interlinkages of events. Approach it with curiosity; over time, it becomes less of a chore and more enlightening experience.

3.5 Disasters (Global)





3.6 Disaster affected areas (India)





Smart and Effective Notes Making for UPSC CSE Principles and Strategies



Why Notes Making?



Principles of Notes Making



- (E) Personalize Notes: Understand your learning style for effective customization which should be prepared in an integrated manner for both Prelims and Mains examination.
- **Format Choice:** Opt for digital, handwritien, or a hybrid approach based on learning ease.
- **Summarization and Organization:** Condense passages, use bullet points for clear organization.
- Current Affairs Integration: Enhance note relevance by integrating current affairs with static topics.
- Language Precision: Emphasize keywords, concepts, and examples; avoid complete sentences.



Essential Learning Resources.

Smart Strategies for Effective Notes Making



Reliable Sources

Choose reputable sources that meet the demands of the examination.



Integrate Visual Aids

Use diagrams, flowcharts, and mind maps to visualize complex relationships between topics.



/ Summarize and Organize

Highlight or underline important points while reading, then summarize these in your own words.



Current Affairs

Create a dedicated section and link it to corresponding static topics for a comprehensive understanding.



Link to the UPSC Syllabus

To ensure easy referencing of subject, topic, and subtopic for efficient exam preparation.



Regular Revision

Frequently revisit your notes to reinforce your memory and improve your retention.



🖞 Use bullet points, headings, and subheadings to structure your notes clearly.

VisionIAS Smart Quality Content 🎡

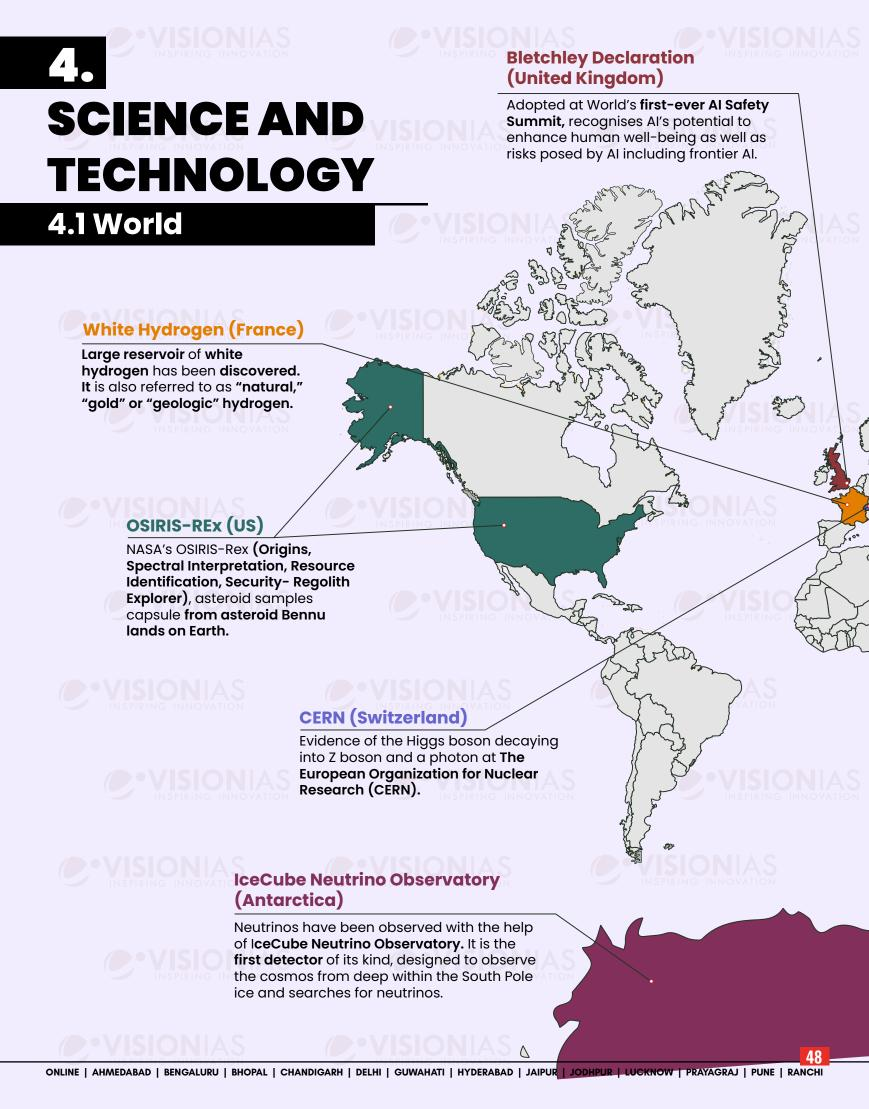
Designed and developed for smooth understanding, learning, retention, and reproduction of content in the UPSC Examination. Further, it also facilitates smart and efficient note-making.



- **Up-to-date Information:** Offers latest, relevant study materials aligned with current exam requirements.
- **Analytical Skills Development:** Boosts essential critical and analytical thinking through quizzes.
- Resource Optimization: Uses infographics & smart presentations for more efficient time and resource utilization.
- **Enriched Presentation:** Utilizes thematic colors and tables for fast information identification and recall.



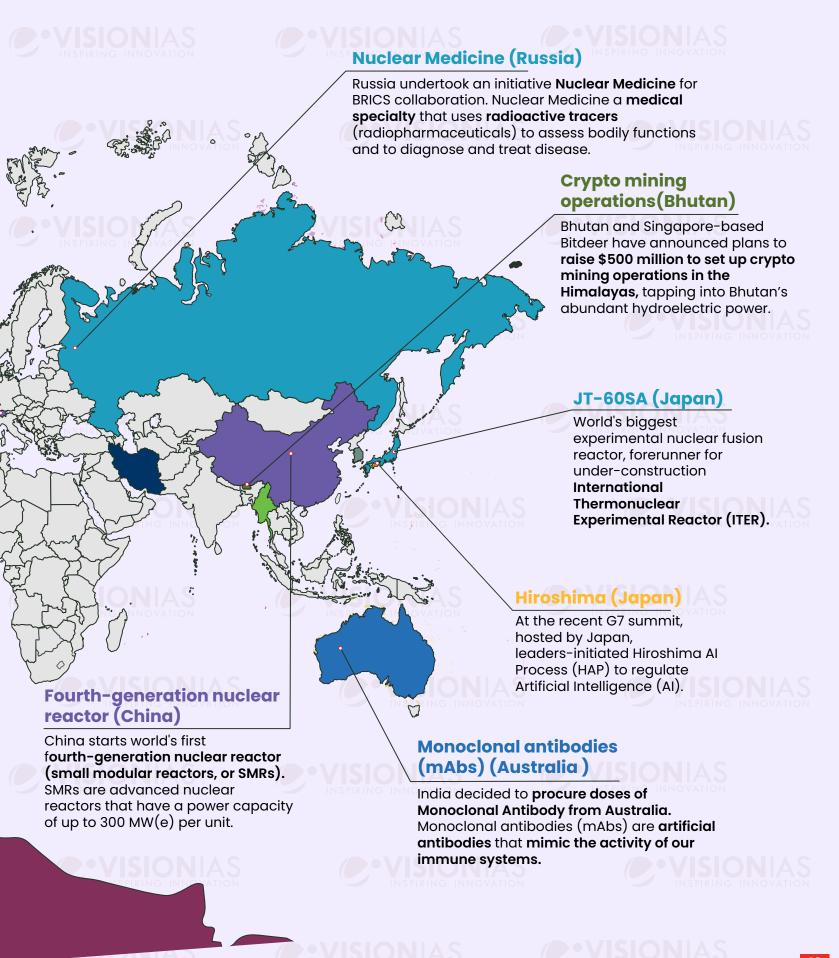
Scan to know more. explore, and integrate the Smart Quality Content in your learning.











Vanadium (Gujarat)

Vanadium has been found in sediment collected from Gulf of Khambhat, Gujarat. Vanadium is a scarce element, hard, silvery grey, ductile and malleable transition metal.

Kakrapar-4 (Gujarat)

- Decirion National Nat
 - ➤ Criticality refers to a condition in nuclear reactor operations where the number of neutrons produced by fission reactions is sufficient to sustain a self-sustaining chain reaction.

3D printed Post Office (Karnataka)

India's first 3D printed post office has been inaugurated in Bengaluru. 3D printing is an additive manufacturing (AM) process that involves printing small layers of material and then fusing them together to form a physical product.

India Innovation Centre for Graphene (IICG) (Kerala)

India's first Graphene Centre "India Innovation Centre for Graphene (IICG) has been set up in Kochi. IICG aims to foster R&D, product innovation and capacity building in the area of Graphene and 2D material systems.











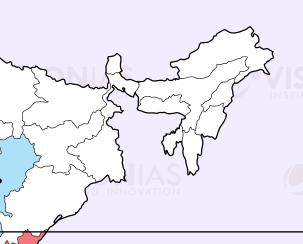


New Delhi Declaration (New Delhi)

At the Global Partnership on Artificial Intelligence (GPAI) summit, New Delhi Declaration was adopted. Declaration aims to mitigate risks (unemployment, lack of transparency etc.) arising from Artificial Intelligence (AI) systems.

Battery Energy Storage System (BESS) (Chhattisgarh)

Solar Energy Corporation of India Limited (SECI) successfully commissioned India's largest BESS, which stores energy using solar energy. BESS is categorized under the electrochemical storage system which uses different electrochemical reactions to store electricity.



LIGO-India (Maharashtra)

Cabinet approved Laser Interferometer Gravitational-wave Observatories (LIGO)-India, gravitational-wave detector to be built in Hingoli.

Robotics Framework (Telangana)

Telangana has become the first state in the country to launch a state robotics framework with a vision to create a sustainable robotics ecosystem.

Aditya-L1 (Andhra Pradesh)

Aditya-L1, first Indian space mission to study sun, was launched by Polar Satellite Launch Vehicle (PSLV) - C57 from Sriharikota.

Nipah Virus (NiV) (Kochi, Kerala)


- D Kerala has witnessed outbreak of NiV.
 - ➤ NiV is a zoonotic virus (transmitted from animals to humans) and can also be transmitted through contaminated food or directly between people.



THE PLANET VISION

In a world facing unprecedented environmental challenges, staying informed and empowered is more crucial than ever. VisionIAS brings you 'The Planet Vision', a simplified, informative, and interactive magazine to delve into the complexities of the environment.

With the belief, that individual efforts and awareness are the key to a sustainable future, the magazine seeks to inspire and educate people to develop a deeper understanding and appreciation for the environment, nature & planet.



Objectives of 'The Planet Vision'



Sensitise the young generation: Highlighting pressing environmental issues and their multifaceted impacts.



Inspire Action and Promote Sustainable Lifestyle: Inspiring stories and case studies to motivate readers to make environmentally conscious choices.



Bridge Environmental Science and Public Understanding: Presenting complex scientific concepts in a simple and interactive manner.



Showcase Solutions: Spotlight innovative technologies, projects, and initiatives that offer solutions to environmental challenges.



Highlight Local Efforts: Showcase local conservation efforts, community initiatives, and grassroots projects that make a positive impact on the environment.

Who is the magazine for?

The Magazine is designed for students, eco-conscious individuals, educators, environmentalists, and anyone who cares about the health of our planet.

Key elements of the 'The Planet Vision'



Cover Stories: Thought-provoking articles about a critical ongoing environmental issue, along with the mitigation strategies adopted at the national and international levels.



Briefing and Developments: Stay informed about the latest environmental news, trends, and solutions.



Protect and Preserve: Inspirational stories of local conversation efforts.



Environment and You: Illustrating ways to make environmentally conscious choices in everyday life.



Green Tech: New and emerging technologies in the field of environment.



Interactive elements:

- Snapshot: Telling a story through capturing images.
- Quizzes and crosswords: To test your understanding and knowledge as a reader.



Look deep into nature, and then you will understand everything better.

-Albert Einstein



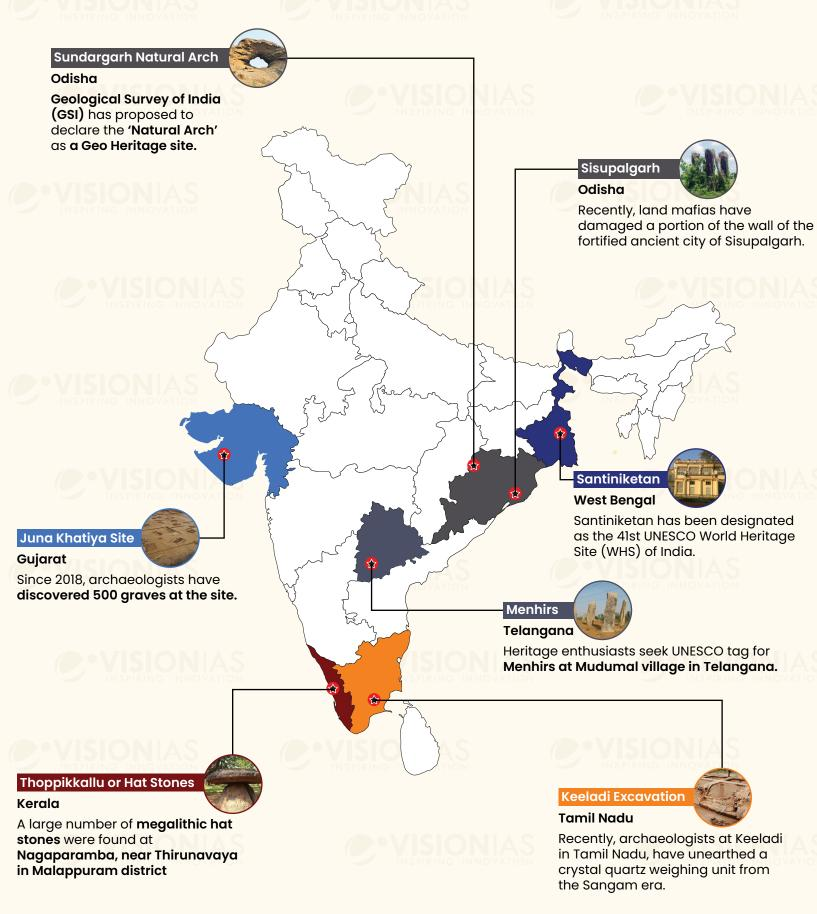
Scan the QR code, to download and read the Magazine:

5. CULTURE

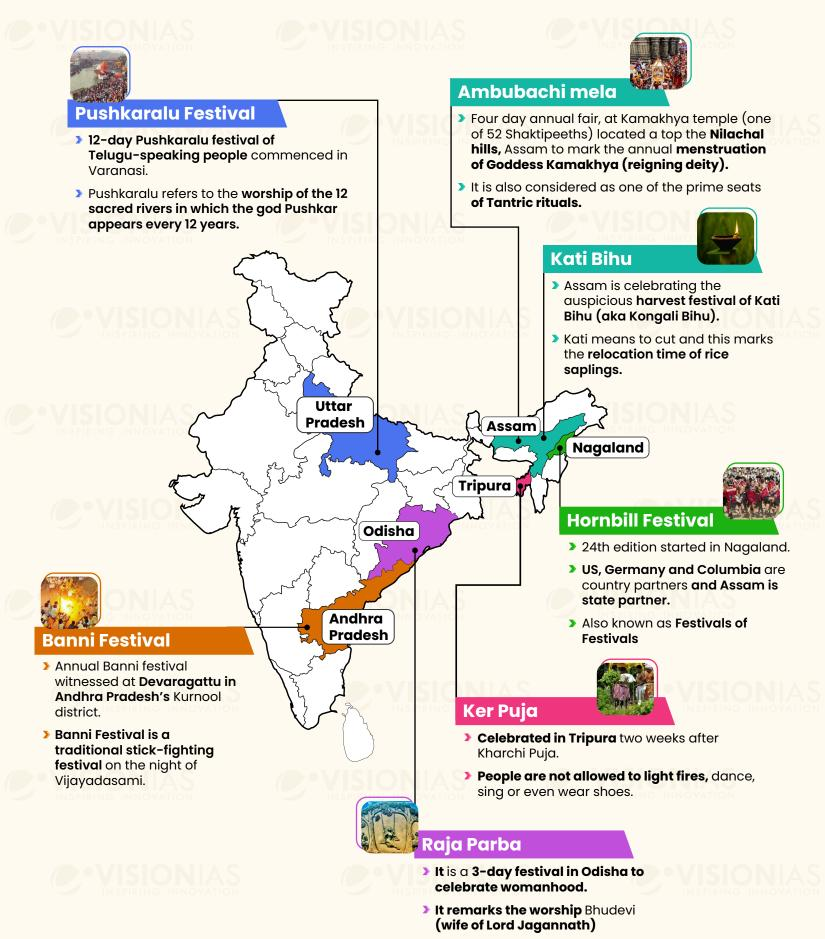
5.1 Temple in News



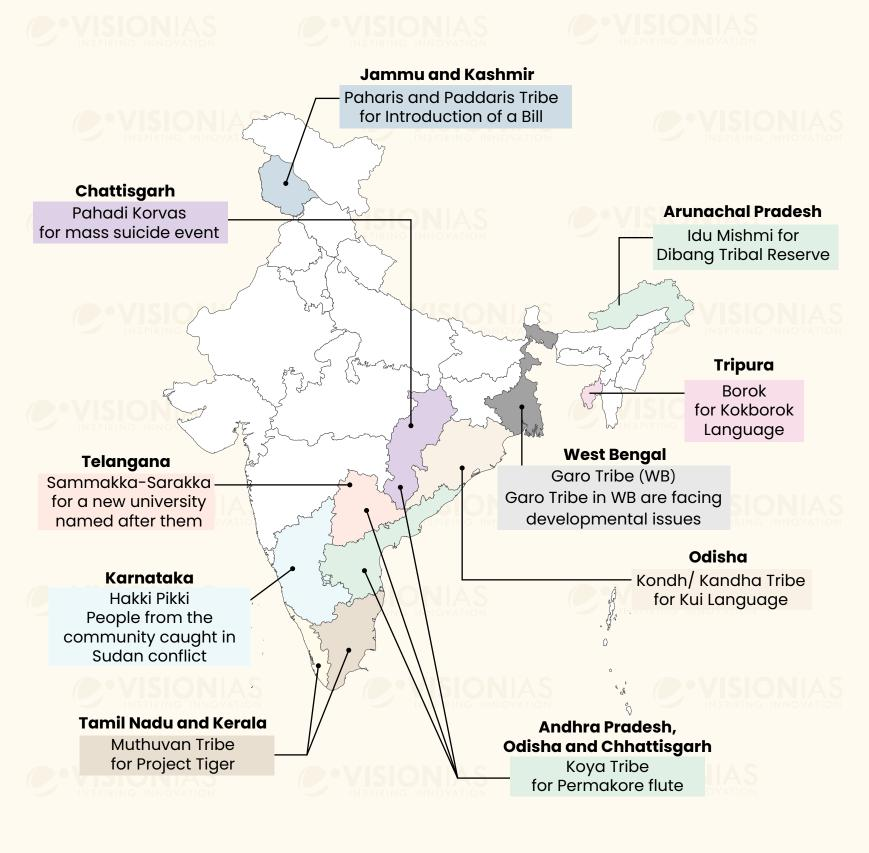
5.2 Key Cultural Sites



5.3 Festivals in News

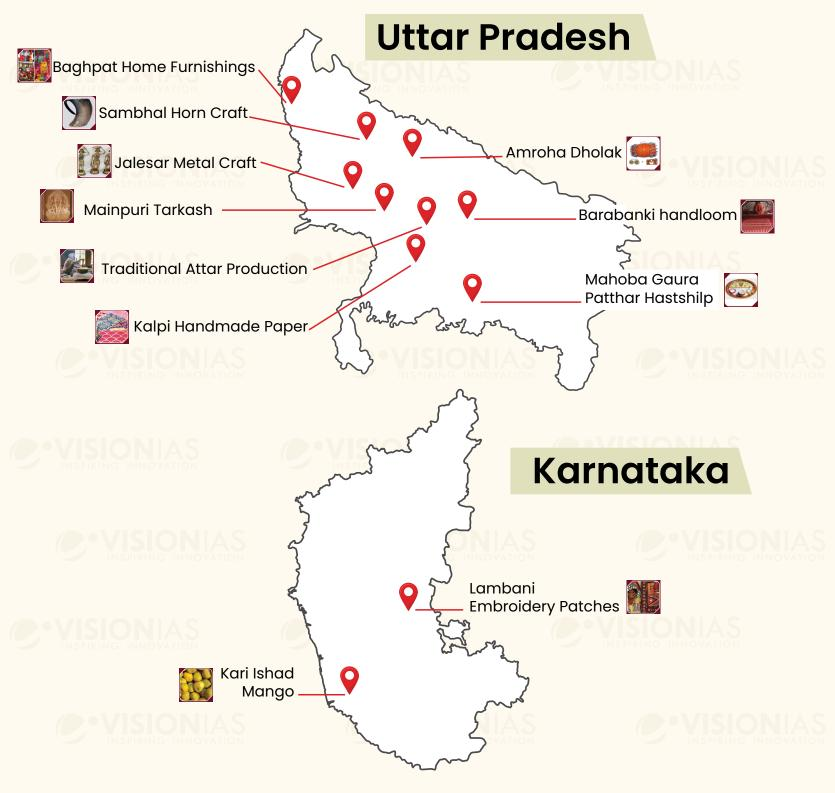


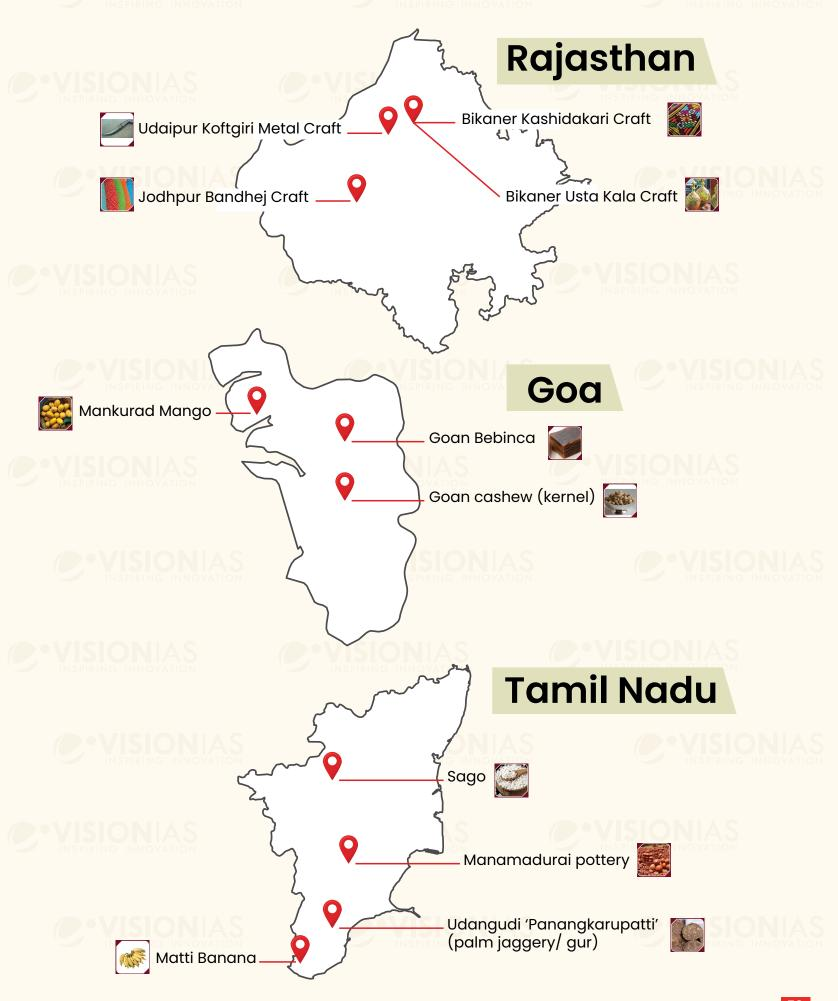
5.4 Tribal Art and Culture

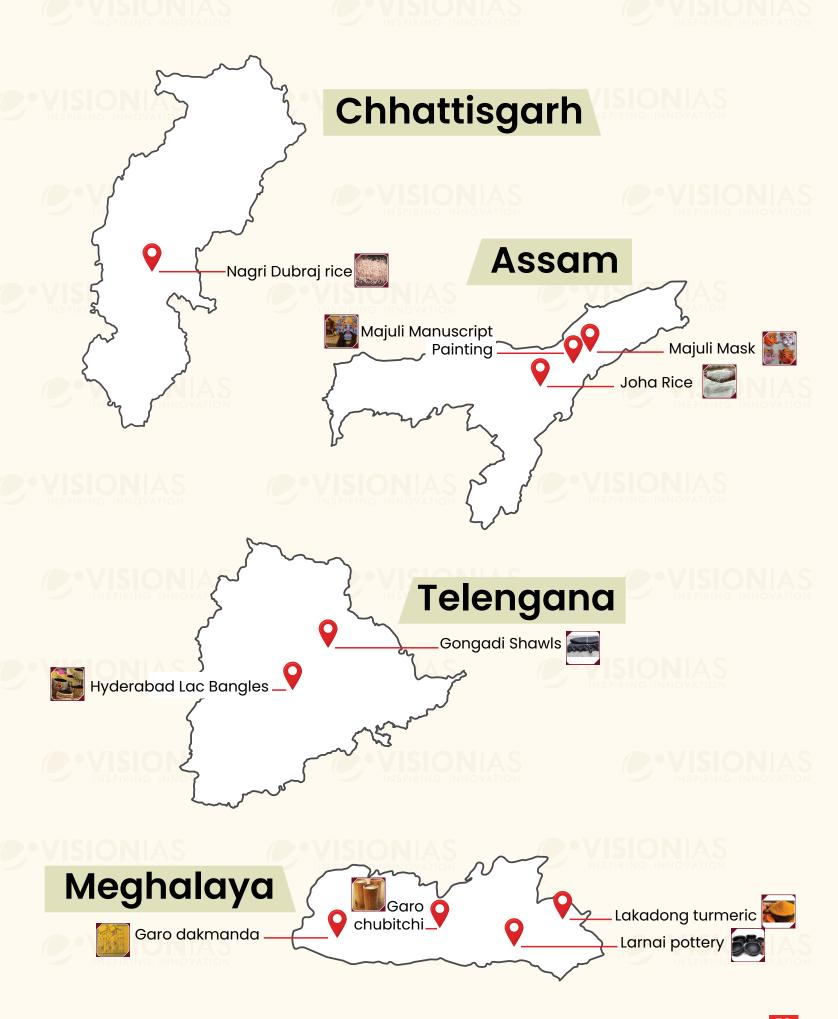


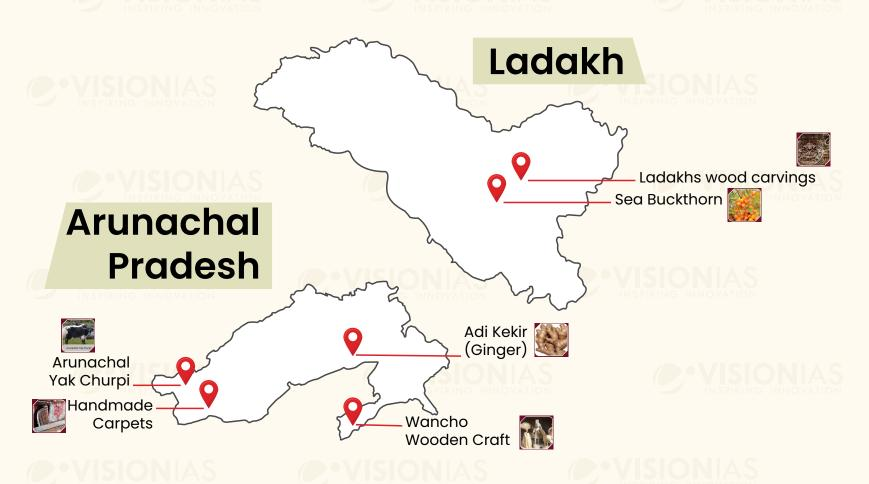


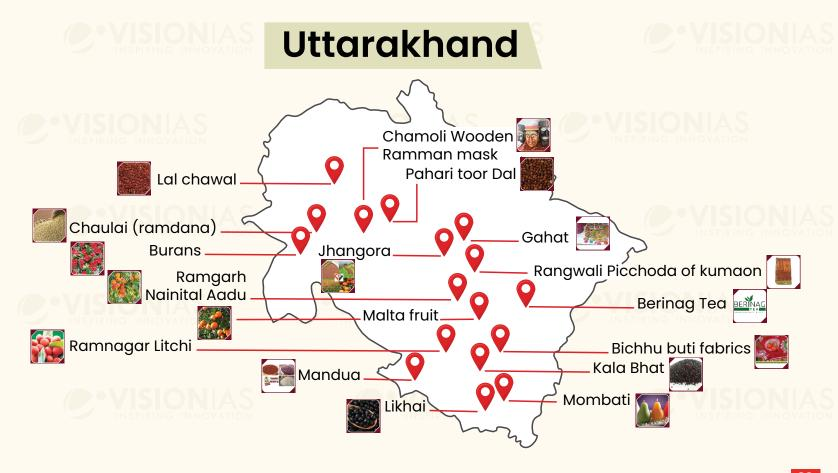
5.5 GI Tags





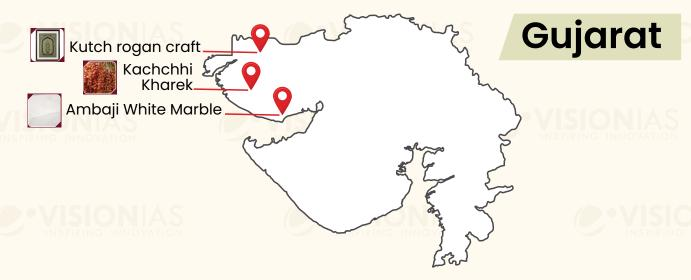




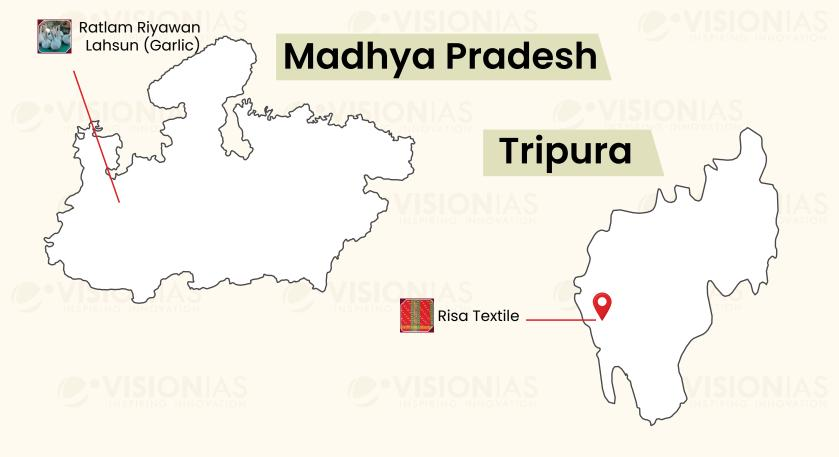








Andhra Pradesh Andhra Pradesh



Classes also Available



Foundation Course

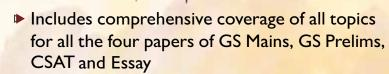
NERAL STUDIES

PRELIMS CUM MAINS

2025, 2026 & 2027

17 MAY, 1 PM | 4 JUNE, 9 AM

♀ GTB Nagar Metro 21 MAY, 5:30 PM



SCAN QR CODE TO GET REE COUNSELING

- Access to Live as well as Recorded classes on your personal online Student Platform
- ▶ Includes Personality Development Programme
- Duration for 2025 Program: 12 months
- **AHMEDABAD** BENGALURU **20 JUNE 15 MAY** CHANDIGARH **HYDERABAD**
 - **5 APRIL 10 MAY**
 - **JODHPUR** LUCKNOW **20 MAY 17 MAY**

BHOPAL 21 MAY

JAIPUR 7 MAY

> **PUNE** 5 MAY

▶ Duration of each class: 3-4 hrs, 5-6 days a week (If need arises, classes can be held on Sundays also)

NOTE-Students can watch LIVE video classes of our COURSE on their ONLINE PLATFORM at their homes. The students can ask their doubts and subject queries during the class through LIVE Chat Option. They can also note down their doubts & questions and convey to our classroom mentor at Delhi center and we will respond to the queries through phone/mall.



Continuous Individual **Assessment**

Students are provided personalized, specific & concrete feedback and attention through regular tutorials, mini tests and All IndiaTest Series



Read by All, **Recommended by All**

Relevant & up-to-date study material in the form of magazines compiled by a dedicated team of experts



Personal Guidance Simplified

Receive one-to-one guidance on a regular basis to resolve your queries & stay motivated



All India Test

Opted by every 2 out of 3 selected candidates. The VisionIAS Post Test Analysis provides corrective measures and also continuous performance improvement



Never Miss

Technological support to access recorded classes, resources, track your Absolute & Relative performance through your own student portal

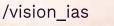


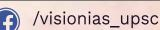
Preparation Uninterrupted

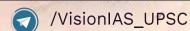
Organize all your lectures and study material effectively & access them from anywhere, anytime











Heartiest ngratillations to all Successful Candidates



in TOP 20Selections in CSE 2023

from various programs of **Vision IAS**





Animesh **Pradhan**



Ruhani



Srishti **Dabas**





Nausheen



Aishwaryam Prajapati



in **TOP 50** in **CSE 20 22**



Ishita **Kishore**



Garima Lohia



Uma Harathi N



SHUBHAM KUMAR CIVIL SERVICES EXAMINATION 2020



HEAD OFFICE

Apsara Arcade, 1/8-B 1st Floor, Near Gate-6 Karol Bagh Metro Station

MUKHERJEE NAGAR CENTER

Plot No. 857, Ground Floor, Mukherjee Nagar, Opposite Punjab & Sindh Bank, Mukherjee Nagar

GTB NAGAR CENTER

Classroom & Enquiry Office, above Gate No. 2, GTB Nagar Metro Building, Delhi - 110009

FOR DETAILED ENQUIRY

Please Call: +91 8468022022, +91 9019066066



enquiry@visionias.in



/c/VisionIASdelhi



/visionias.upsc



(o) /vision _ias



✓ VisionIAS_UPSC























